



Aqua-add kick – off conference Introduction of Bremerhaven - Geestemünde







Location of Bremerhaven



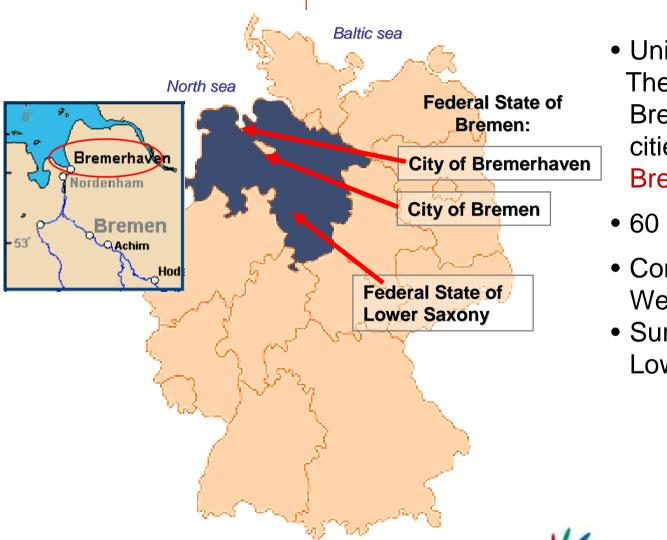


- Bremerhaven lies in the north of Germany
- A city of the free citystate of Bremen, a state of the Federal Republic of Germany.
- Largest German city at the north sea coast





Location of Bremerhaven



 Unique situation: The federal state of Bremen consists of two cities: Bremen and Bremerhaven

Bremerhaven

Discover the Sea.

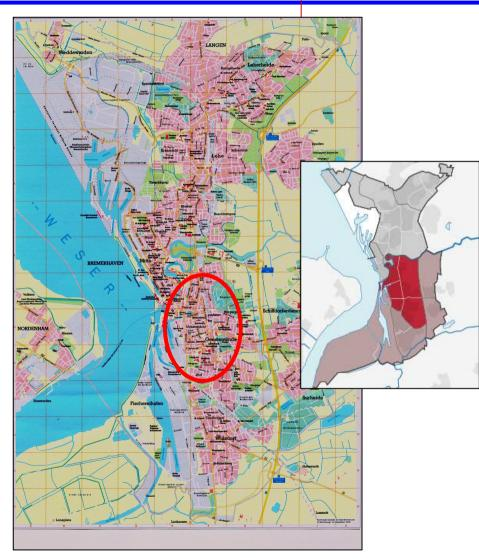
- 60 km distance
- Connected by the river Weser
- Surrounded by state of Lower Saxony





Map of Bremerhaven






- Founded in 1827
- Size: 93,82 km²
- Inhabitants: 113.500 (Sept. 2011)
- Originally planned and built as 'Bremer haven' = 'port of Bremen'
- Bremerhaven today is a city in its own right (own constitution)
- The district of "Geestemünde" is located in the centre of Bremerhaven.
- It is located where the river Geeste mouths into the river Weser.

Aqua-Add Project, Kick-Off Conference, Eindhoven/NL, 28.-30.3.2012



Geestemünde





The district of **Geestemünde** needs to be **revitalised**.

The area needs a concept **using the potential of the river** in order to become more attractive, contribute to quality of life, and encourage SMEs and shop owners to stay in and/or move to the district.





Our Aqua-Add approach



As Aqua-Add partner, we would like to initiate and support testing strategies to improve the integration of water in our spatial development processes.



- Through activities together with local stakeholders, we are planning to make significant water-places visible and accessible.
- A cross-cutting approach and the increase of local networks, business improvement districts, etc. is necessary.

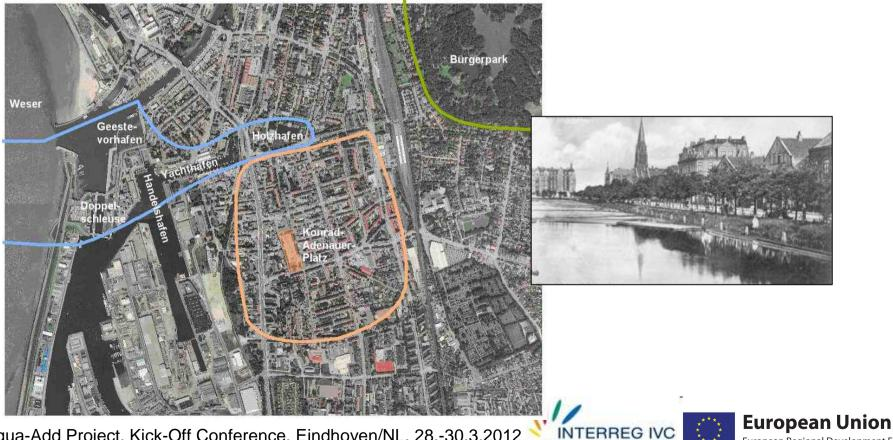






European Regional Development Fund

Only little share of open space in Geestemünde Great potential through historic location at the waterfront





Increase the living conditions









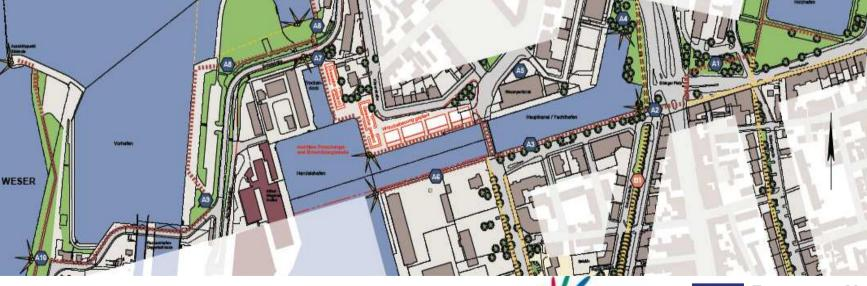
GEESTE



- A "water axis" for pedestrians and cyclists shall be developed, aiming to:
- increase the accessibility of the two rivers,
- increase attractiveness of the

district

 increase awareness of the proximity to water,
raise the desire of citizens to live and work in Geestemünde.



Aqua-Add Project, Kick-Off Conference, Eindhoven/NL, 28.-30.3.2012



Simplify complex crossings





<u>Complex crossing:</u> Holzhafen / green space / Elbinger Platz



SEESTADT BREMERHAVEN Rediscover hidden watersides





Hidden watersides: Marina and AOK-waterside

Aqua-Add Project, Kick-Off Conference, Eindhoven/NL, 28.-30.3.2012





Marine Research and Development





Marine Research and Development mile: Planning and execution by the Bremerhaven business development agency

Aqua-Add Project, Kick-Off Conference, Eindhoven/NL, 28.-30.3.2012





Experience water













How do I get to the water?

Attractive trails in the district:

Bülkenstraße (finished) Achse Ulmenstraße Gehwege Klußmannstraße Ramsauer Straße Max-Dietrich-Straße



Aqua-Add Project, Kick-Off Conference, Eindhoven/NL, 28.-30.3.2012







Tel.: 0471/590-2528 Fax: 0471/590-2981 Email: Theresia.Lucks@ magistrat.bremerhaven.de

Tel.: 0471 / 590 3248 Fax: 0471 / 590 2079 E-Mail: Gudrun. Heckemeier@ magistrat.bremerhaven.de

fon, 49 0471-590-2520 fax 49 0471-590-2660 e-mail: Liselotte Gundermann@ magistrat.bremerhaven.de Germany fon: +49471 590-3396 fax: +49471 590-2800 e-mail: claudia.harms@ magistrat.bremerhaven.de

Aqua-Add Project, Kick-Off Conference, Eindhoven/NL, 28.-30.3.2012 INTERREG IVC

